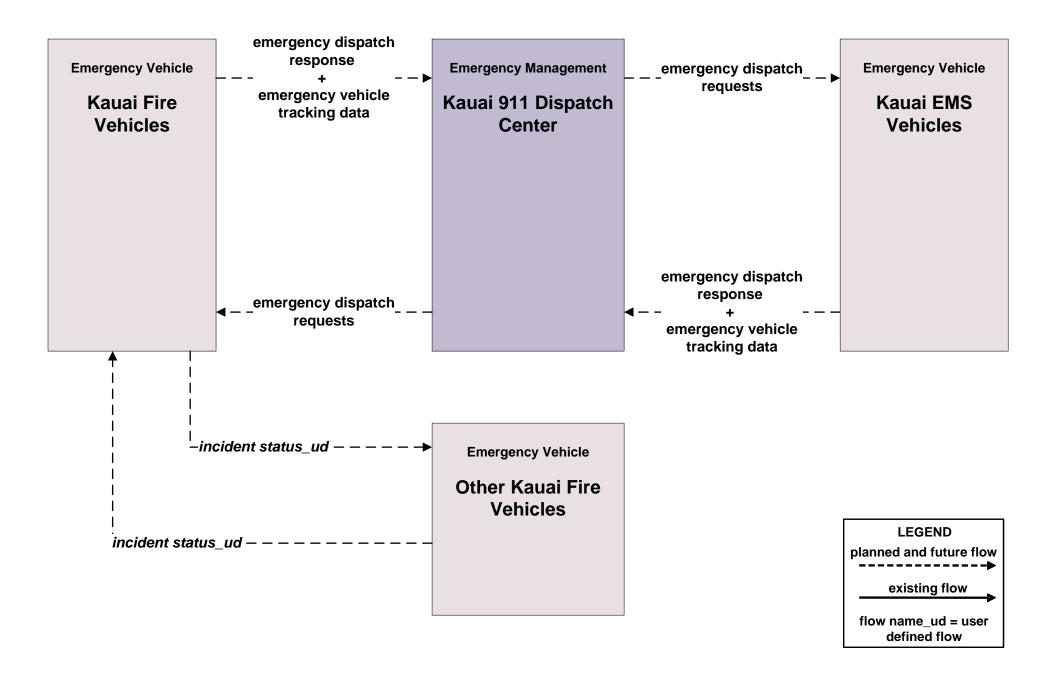
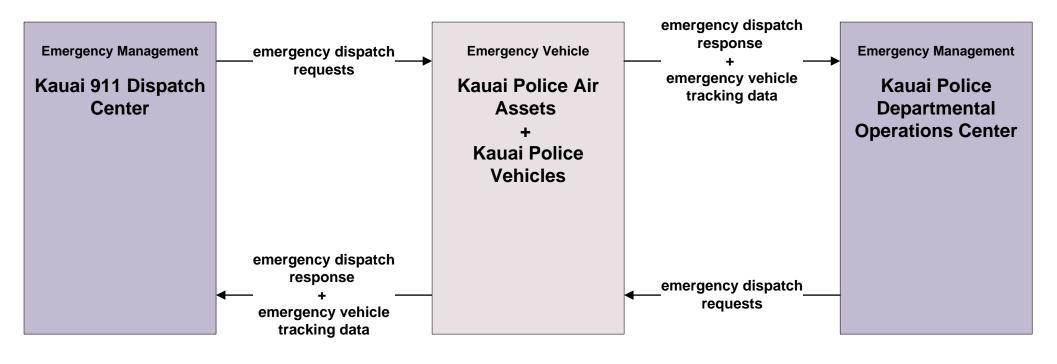
# **Kauai Regional ITS Architecture**

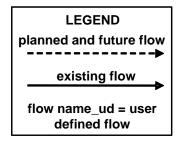
# **Customized Service Package Diagrams**

# **Emergency Management (EM)**

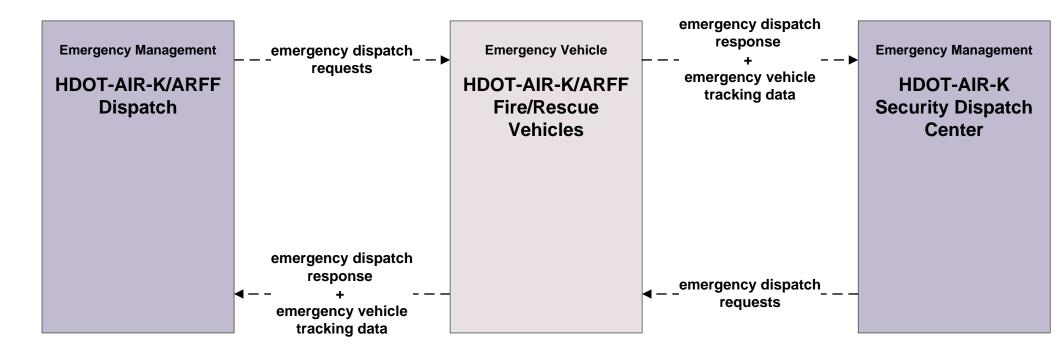
# EM01 - Emergency Call-Taking and Dispatch Kauai Fire and EMS

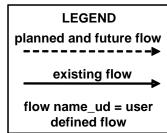




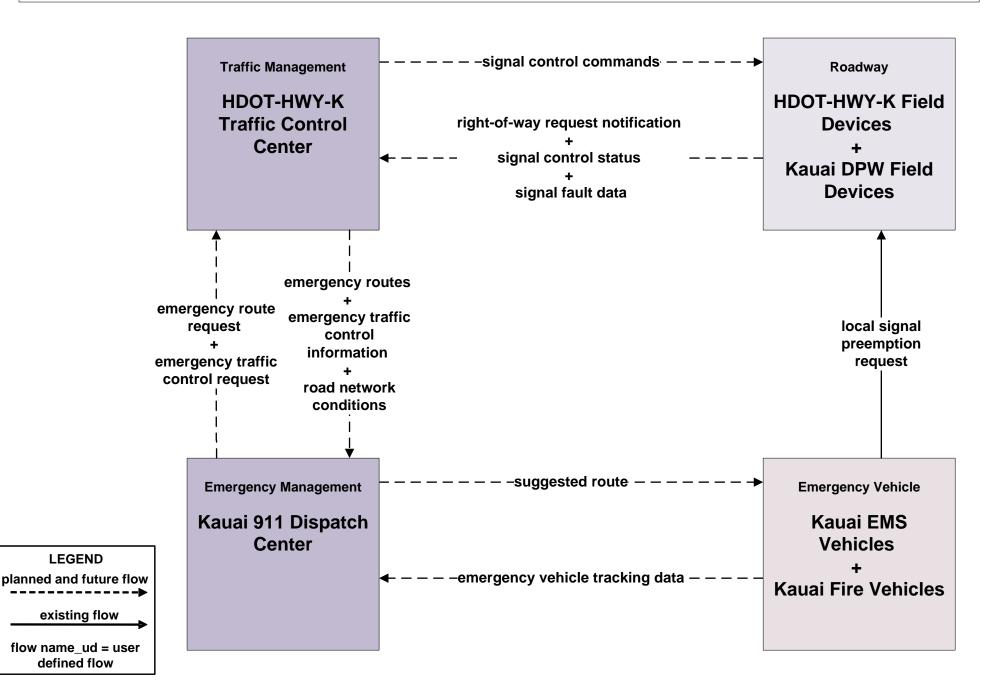


## EM01 - Emergency Call-Taking and Dispatch HDOT-AIR-K/ARFF




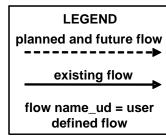


## EM02 - Emergency Routing HDOT Highways Kauai District (HDOT-HWY-K) and Kauai Fire and EMS

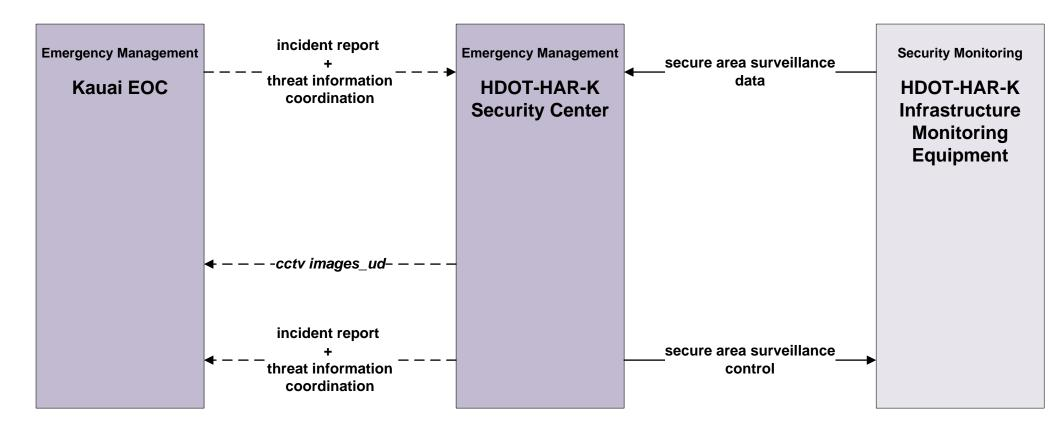


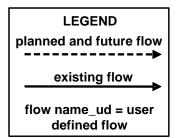
# EM02 - Emergency Routing Kauai EMS






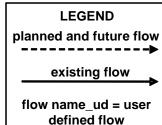
# EM05 - Transportation Infrastructure Protection HDOT Harbors, Kauai District (HDOT-HAR-K)



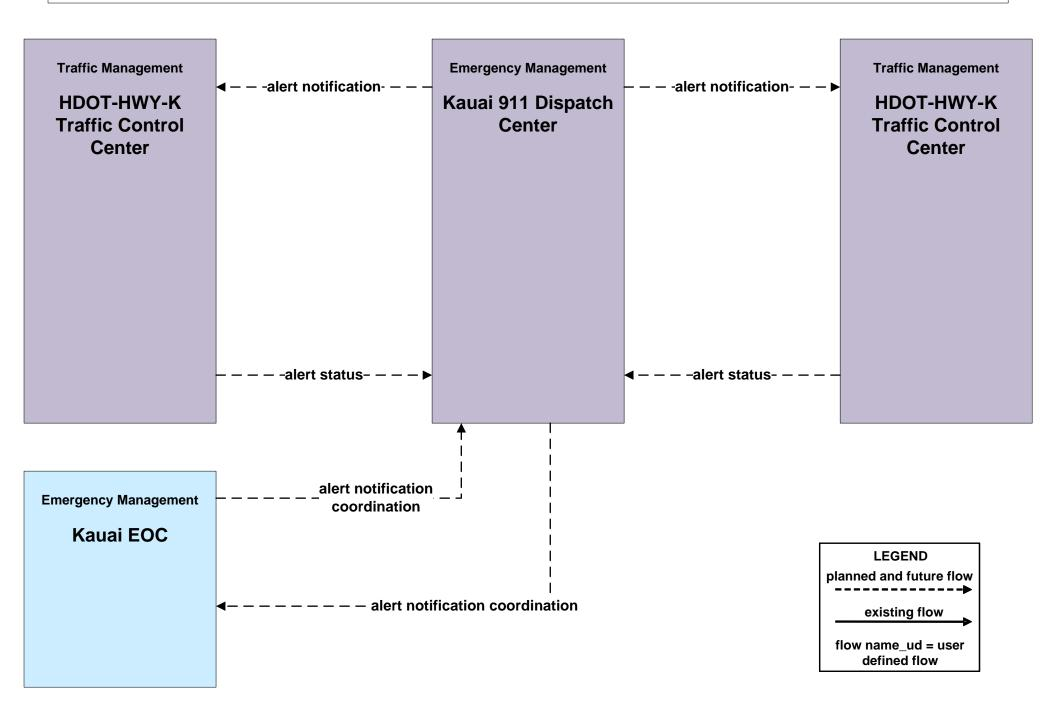


## EM05 - Transportation Infrastructure Protection HDOT Airports, Kauai District (HDOT-AIR-K)

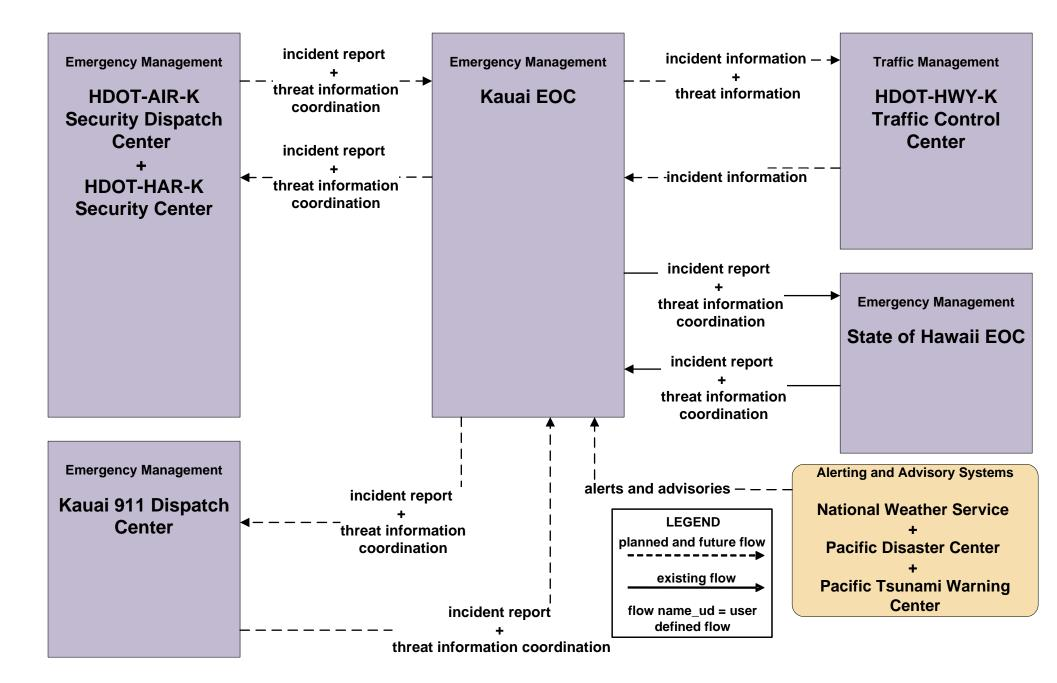




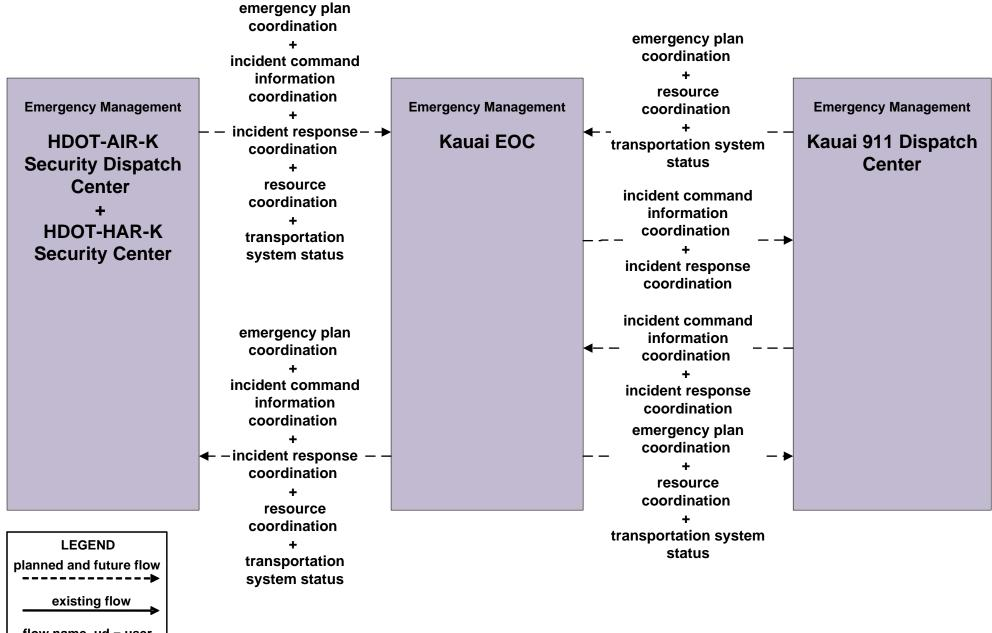
# EM06 - Wide Area Alert Maile Amber/Silver Alerts



### EM07 - Early Warning System Kauai EOC

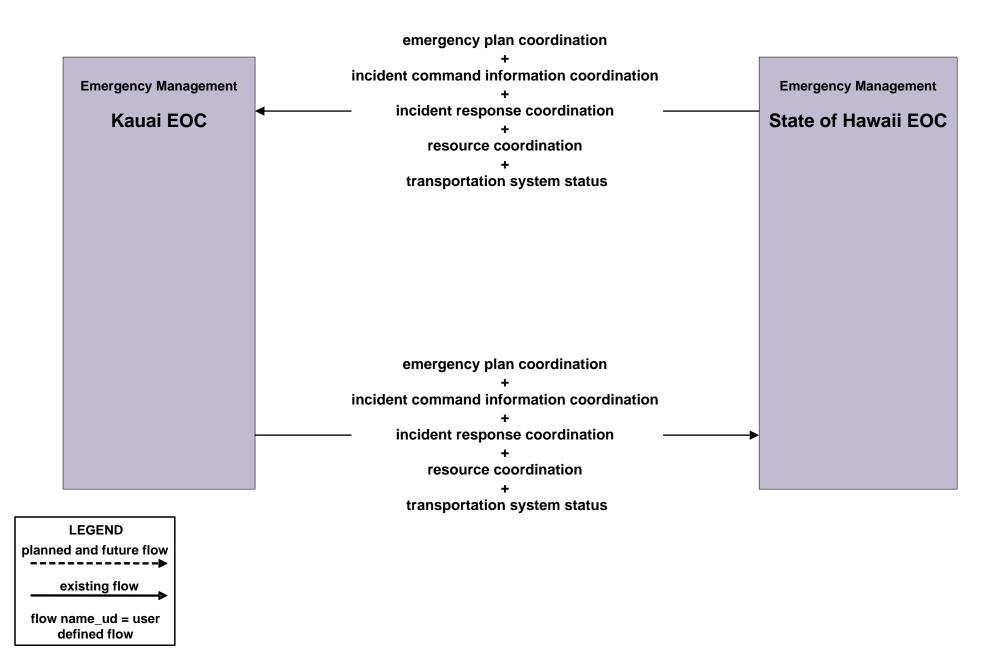


#### EM08 - Disaster Response and Recovery Kauai Emergency Operations Center (1 of 3)

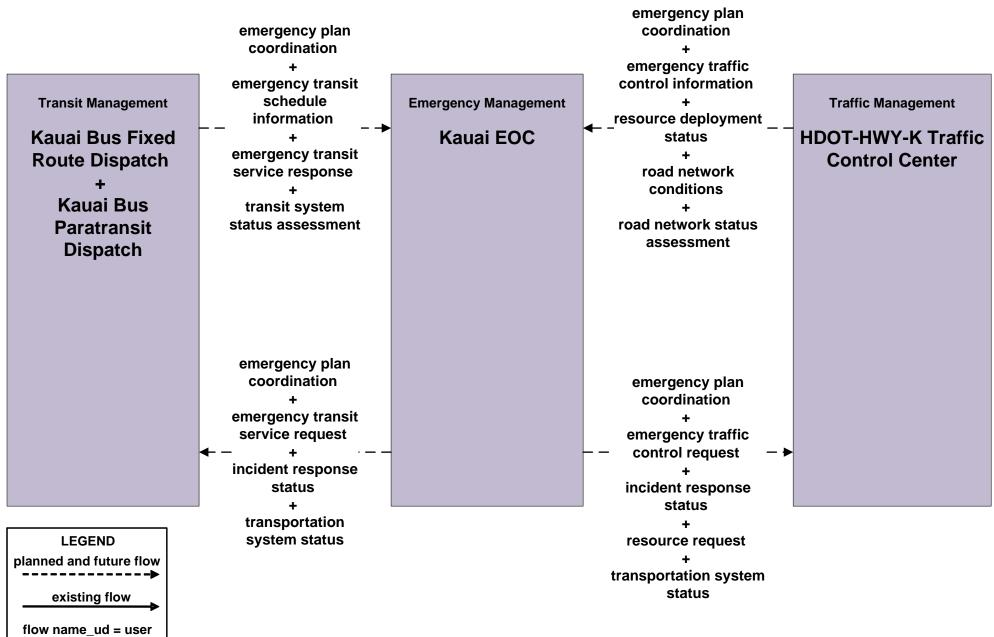


flow name\_ud = user defined flow

# EM08 - Disaster Response and Recovery Kauai Emergency Operations Center (2 of 3)

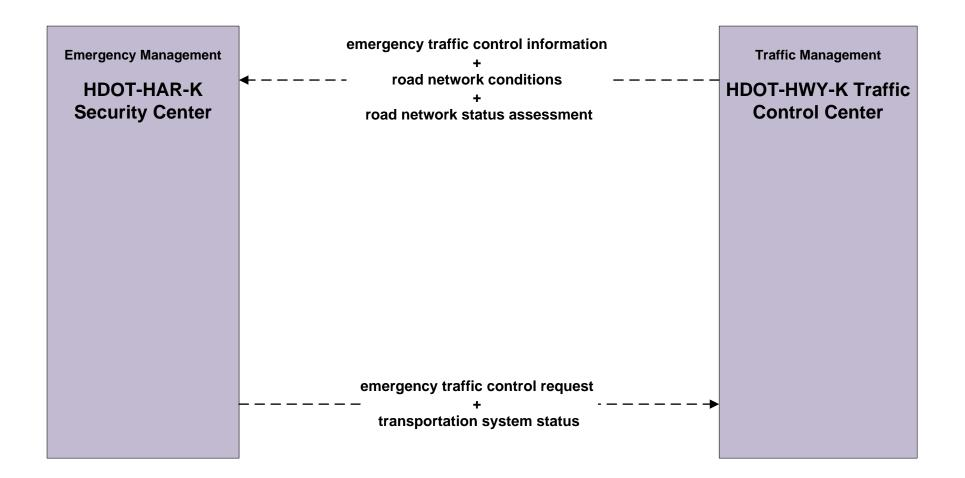


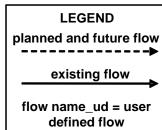
#### **EM08** - Disaster Response and Recovery Kauai Emergency Operations Center (3 of 3)



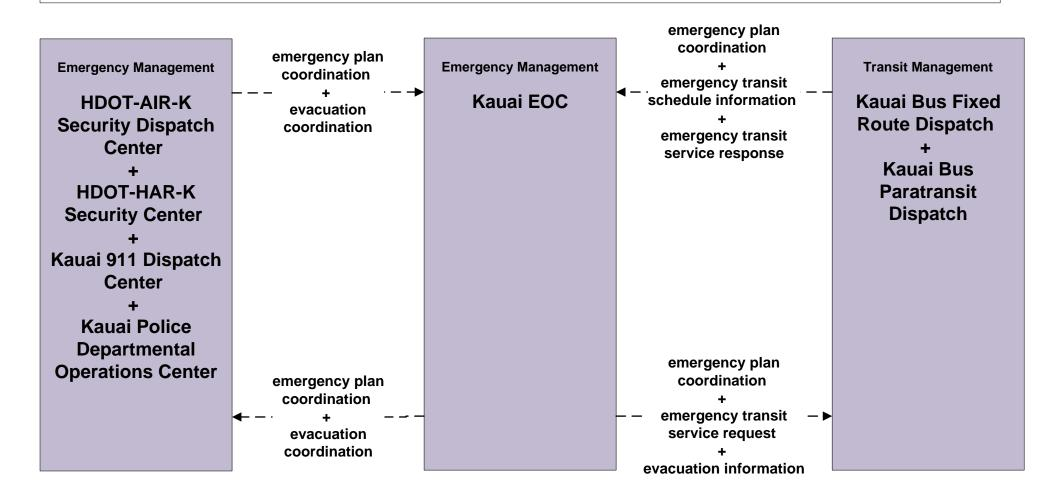
defined flow

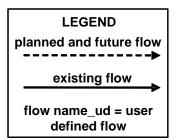
#### EM08 - Disaster Response and Recovery HDOT



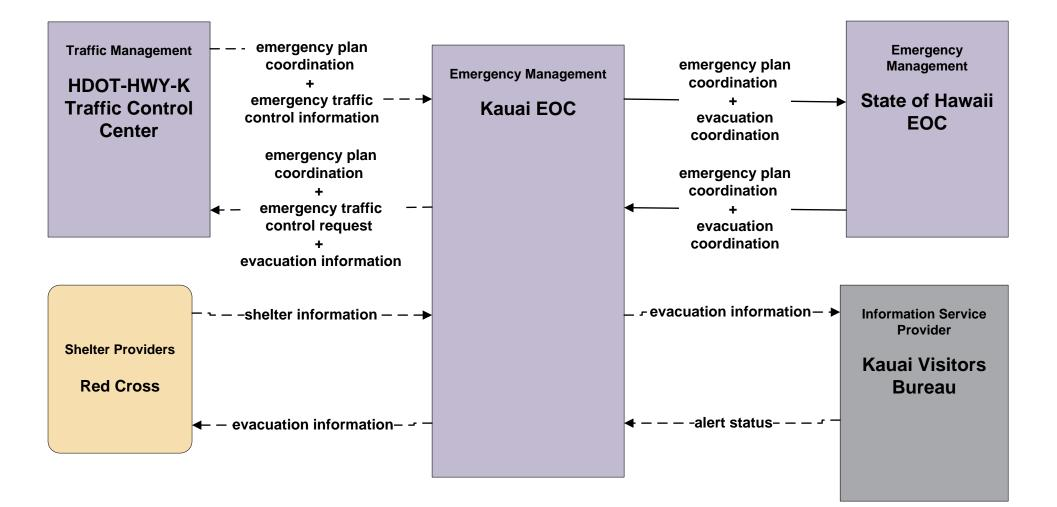


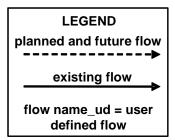
#### EM09 - Evacuation and Reentry Management Kauai Emergency Operations Center (1 of 2)

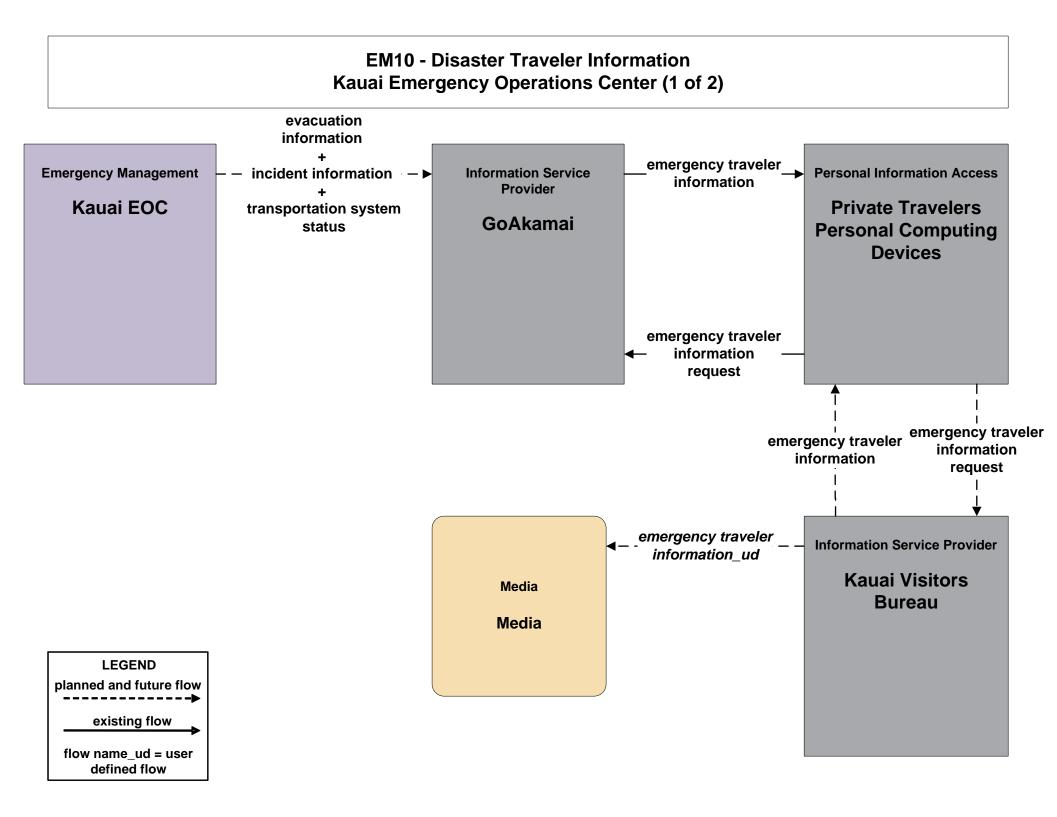




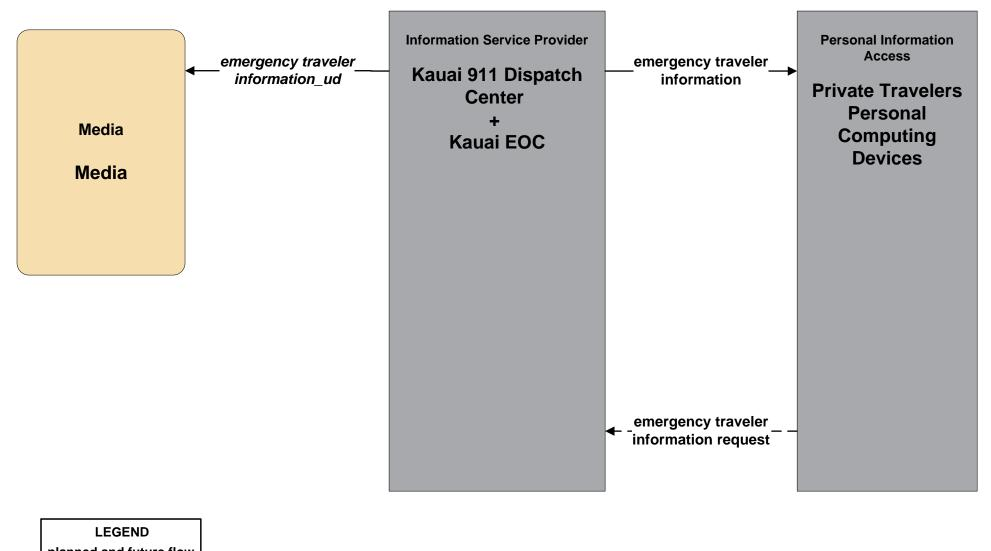
#### EM09 - Evacuation and Reentry Management Kauai Emergency Operations Center (2 of 2)







# EM10 - Disaster Traveler Information Kauai Mass Public Notification System (2 of 2)



planned and future flow

existing flow

flow name\_ud = user defined flow